#### NOTICE OF PUBLIC AUCTION SPECIAL COMMISSIONER'S SALE OF REAL ESTATE COUNTY OF GRAYSON, VIRGINIA

Pursuant to the terms of those certain Decrees of Sale entered in the Circuit Court of County of Grayson, the undersigned Special Commissioner will offer for sale at a simulcast (with online and in person bidding) public auction the following described real estate at **The Crossroads Institute** located at **1117 E. Stuart Dr. Galax, Virginia 24333**, on **April 15**, **2025** at **11:30 AM**.

The sale of such property is subject to the terms and conditions below, and any term or conditions which may be subsequently posted or announced by For Sale At Auction ("Auctioneer") and Taxing Authority Consulting Services, PC ("TACS"). Subsequent announcements take precedence over any prior written or verbal terms of sale.

	Property Owner(s)	Tax Map No.	TACS No.	Property Description
J1	Deran McDarrell Brewer	32-A-52A	591659	498 Buck Mtn Rd., Troutdale
J2	Kathleen M. Alfano	65-2-3B	852283	3.289 +/- acres, vacant lot
J3	David Keith Goodman	98-A-12	852311	Vacant Land, Oldtown Magisterial District, (not mapped on GIS)
J4	Bonnie G. Plummer	25A1-4-114	591395	165 W. Main St., Fries
J5	Viola D. Blevins, Estate	61-A-10	591587	1387 Pond Mtn Ln, Whitetop
J6	Kenneth Miller	32-A-70B	591775	20 Honey Grove Rd. Troutdale (not mapped on GIS)
J7	Darren Dewayne Lineberry	25D1-A-48	591739	647 Eagle Bottom Rd., Fries
J8	Sandra B. Martin	58-A-122	591714	65 Pigeon Ln, Galax,
J9	Timothy Frazier	74-A-44	591773	583 Riding Trail Rd., Independence
J10	Isaac Blevins	64-A-4	591561	1877 Middle Fork Ln, Whitetop
J11	Doley C. Moss	33-A-75B	591795	4.63 +/- acres, along Little Wood Ln
J12	Gracy Mae Spears	39-A-85	852291	1773 Turkey Knob Rd., Fries
J13	Irene C. Bennett	73A2-A-103	852278	523 Melrose Ln, Independence
J14	Clarence M. Brown	25C-A-22	591666	1244 Stevens Creek Rd. Fries
J15	Clarence M. Brown	25C-A-10	591666	Unknown acreage along Stevens Creek Rd.

J16	Judy McMillian	52-A-41A	436723	Elliott Pl (not mapped on GIS)
J17	Judy McMillian	52-A-38B	436723	7.019 +/- acres along Elliott Pl
J18	Carl S. McMillian	52-A-38A	591774	2568 Elliott Pl. Independence
J19	Mamie Reedy	62-A-110	852284	15569 Highlands Parkway Whitetop
J20	George C. Frye	55-A-18	591687	2195 Riverside Dr. Independence
J21	Katherine McKinney Sexton	70-A-9	852300	7522 Wilson Hwy, Independence

**GENERAL TERMS OF SALE:** All sales are subject to confirmation by the Circuit Court. The Special Commissioner has the right to reject any bids determined to be unreasonable in relation to the estimated value of the Property. Any unsold property will be offered for sale again at the next auction, whenever that may be.

Properties are conveyed by Special Warranty Deed, subject to any easements, covenants, agreements, restrictions, reservations, and any and all rights of record which may affect the property. Properties are offered for sale as-is, where-is, and if-is, with all faults and without any warranty, either expressed or implied. Persons are encouraged to make a visual inspection of the property within the limits of the law and to obtain an independent title search, at their own expense, prior to bidding on any of the properties to determine the suitableness of the property for their purposes. It is not guaranteed that the property has a right-of-way or that it is not landlocked. Property is sold in gross and not by the acre. There is no warranty as to the accuracy of any information contained in the GIS system, nor is the information contained therein a legal representation of any of the features of the property which it depicts. We do not provide and do not assist with obtaining title insurance or title to personal property.

The sale of property to the highest bidder is not contingent upon obtaining financing. Financing, if needed, is the sole responsibility of the high bidder. By bidding, parties are entering into a legally binding contract, waive all rescission rights, and understand that their bid is immediately binding, irrevocable, and enforceable. Additionally, by bidding, parties are representing that they have read, and agree to be bound by, all terms and conditions for this sale. Failure to complete the property purchase will result in forfeiture of any funds paid and may subject the highest bidder to additional damages, which may include expenses and any deficit upon resale.

**PAYMENT TERMS:** The highest bidder shall make a deposit in the amount of twenty-five percent (25%) or One Thousand Dollars (\$1,000.00), whichever is higher, **along with a 10% buyer's premium, subject to a minimum of \$150, added to the final bid**. Bids which are less than One Thousand Dollars (\$1,000.00) shall be paid in full at the time of the auction. Deposits shall not exceed Twenty Thousand Dollars (\$20,000) per parcel. Such sum shall be held by the Special Commissioner and credited towards the purchase price following confirmation of the sale. Subsequent taxes will be prorated from the auction date, and the highest bidder will be responsible for taxes from that date forward.

The balance of the purchase price and recording costs for deed recordation shall be deposited by the highest bidder with the Special Commissioner within fifteen (15) days of confirmation of the sale by the Court.

<u>Terms applicable to In-Person Bidders ONLY</u>: The deposit and buyer's premium are due on the day of the auction. All payments must be made in the form of personal check, cashier's check or money order. <u>No cash will be accepted.</u>

<u>Terms applicable to Online Bidders ONLY</u>: All interested parties must register and be approved by the Auctioneer. Registration and bidding are free of charge and are done through the Auctioneer's website <u>https://www.forsaleatauction.biz/</u>. If any interested bidders are unable to attend for in-person bidding and wish to bid on property, but do not have access to the internet, please contact For Sale At Auction, at (540) 899-1776 for assistance.

The highest bidder will receive their purchase contract and balance due via email following the close of the auction. The contract shall immediately be executed and returned to TACS. The deposit and buyer's premium must be <u>received</u> in full within seven (7) days following the auction closing (no later than April 22, 2025). All payments must be made in the form of certified funds, cashier's check, money order or wire transfer. Cashier's checks and money orders shall be made payable to County of Grayson and forwarded to TACS, at the address shown below. Cash and personal checks will not be accepted. Wire transfer instructions will be provided to the highest bidder upon request.

**GENERAL TERMS**: To qualify as a purchaser at this auction, you may not owe delinquent taxes to County of Grayson and you may not be a Defendant in any pending delinquent tax matter. Questions concerning the registration and bidding process should be directed to the Auctioneer online at <u>https://www.forsaleatauction.biz/</u>, by email to <u>inquiry@forsaleatauction.biz</u> or by phone to , at (540) 899-1776. Questions concerning the property subject to sale should be directed to TACS online at <u>www.taxva.com</u>, by email to <u>taxsales@taxva.com</u>, by phone to 804-548-4429, or by writing to the address below.

Taxing Authority Consulting Services, PC Attn: Tax Sales P.O. Box 31800 Henrico, Virginia 23294-1800

#### SAMPLE "Online bidders ONLY" PURCHASER'S ACKNOWLEDGEMENT AND CONTRACT OF SALE

PURCHASER'S ACKNOWLEDGEMENT AND CONTRACT OF SALE At that certain real estate tax sale which closed on \_\_\_\_\_\_, the undersigned was the highest bidder on the real estate described below, for a bid price of \$\_\_\_\_\_.

Case Name	
Tax Map No.	
Account No.	
TACS No	

I understand that a buyer's premium in the amount \$\_\_\_\_\_\_, and a deposit in the amount of \$\_\_\_\_\_\_ (25% of the purchase price or \$1,000.00, whichever is more, or the entire purchase price if less than \$1,000.00, or \$20,000.00 if purchase price is more than \$80,000.00) is required to be received by TACS within five (5) business days following the auction closing (no later than \_\_\_\_\_\_ at \_\_\_\_\_ EST) and that the balance will be due within fifteen (15) days after confirmation of this sale by the Circuit Court of the \_\_\_\_\_\_, Virginia.

Cashier's checks and money orders shall be made out to \_\_\_\_\_\_ and forwarded to TACS at the address below. Wire transfer instructions will be provided on request. All payments must reference the Tax Map No. of the parcel. I understand that cash and personal checks will not be accepted. I understand that in the event my payment is returned, improperly tendered, or is otherwise not made, the contract of sale may be voided, and the next highest bidder will be contacted to purchase the property.

I understand that this property is being sold subject to any covenants, easements, agreements, restrictions, reservations, conditions of record, and any claims of persons in possession. I understand that this property may not have a right-of-way to a public road, and I hereby accept this limitation. I understand that I will be notified at the address below of the date the Court intends to confirm this sale, and that this Court hearing will be my last opportunity to raise any questions concerning this sale. I understand that this property is offered for sale as-is, with all faults and without any warranty, either expressed or implied, and I confirm that I have satisfied myself as to the property's existence and location prior to the execution of this contract.

I understand that I will be responsible for any real estate taxes on this parcel from the auction closing date. I further understand that in the event I owe delinquent taxes to or am named as a Defendant in any delinquent tax suit filed by the above-named locality, that this contract shall be voidable and I agree to forfeit any right, title or interest that I may have in the real estate to the next highest bidder as listed in the auction documents

If the balance of the purchase price is not paid in full within fifteen (15) days of confirmation, I agree to forfeit all amounts paid and pay any charges incurred by the Special Commissioner or the Court in collecting on the delinquent amount. I further understand that if I

fail to comply with this Purchaser's Acknowledgement and Contract of Sale, that this real estate may be resold and that I will be responsible for any deficiency upon resale, including any expenses that may be incurred.

I understand that by bidding, I have entered into a legally binding contract and that I waive all rescission rights. I understand that my bid was immediately binding, irrevocable, and enforceable. I understand that if I fail to comply with this Purchaser's Acknowledgment and Contract of Sale, that any funds paid hereunder will be forfeited, and that I will be responsible for any deficiency or damages upon resale, including any expenses that may be incurred. I also understand that my electronic signature shall be considered true and accurate for the purposes of this transaction.

I understand that the former owner(s) of this property may for good cause shown, within ninety (90) days from the entry of the Decree of Confirmation in this matter, petition the Court to have the matter reheard. I understand that title to the property described herein will be taken in the name(s) indicated below and I represent that I have the authority to purchase and title the property in the name(s) shown below.

	High Bidder Electronic Signature
	Bidder Name:
	Street Address:
	City, State, ZIP:
	Phone:
	Email:
Title will be taken	in the name of:
Type of Interest:	□Tenants in Common □ Tenants by Entirety with ROS □Joint Tenants with ROS □N/A
If <b><u>purchaser</u></b> cont below.	act information is different from <u>bidder</u> contact information, please provide it

#### **CERTIFICATION**

It is hereby certified that TACS has received this Purchaser's Acknowledgment and Contract of Sale, signed and dated by the above-referenced bidder, on \_\_\_\_\_\_

Taxing Authority Consulting Services, PC Attn: Litigation Department (\_\_\_\_\_) P.O. Box 31800 Henrico, Virginia 23294-1800

#### SAMPLE "In-person bidders ONLY" PURCHASER'S ACKNOWLEDGEMENT AND CONTRACT OF SALE

At that certain Special Commissioner's sale held on April 15, 2025 in the cause styled Grayson County v. \_\_\_\_\_ (Case No. \_\_\_\_\_), the undersigned was the highest bidder on the real estate described below, for a bid price of \$\_\_\_\_\_, and a buyer's premium of \$\_\_\_\_\_.

Tax Map No. \_\_\_\_\_

Account No.

I understand that a deposit of \$\_\_\_\_\_ (25% of the purchase price or \$1,000.00, whichever is more, or the entire purchase price if less than \$1,000.00, or \$20,000.00 if purchase price is more than \$80,000.00) is required to be deposited today with the Special Commissioner and that the balance will be due within fifteen (15) days after confirmation of this sale by the Circuit Court of Grayson County, Virginia. Further, I understand that a buyer's premium is required in this auction and have agreed to pay \$\_\_\_\_\_ as a buyer's premium.

I understand that this property is being sold subject to any covenants, easements, agreements, restrictions, reservations, conditions of record, and any claims of persons in possession. I understand that this property may not have a right-of-way to a public road, and I hereby accept this limitation. I understand that I will be notified at the address below of the date the Court intends to confirm this sale, and that this Court hearing will be my last opportunity to raise any questions concerning this sale. I understand that this property is offered for sale as-is, with all faults and without any warranty, either expressed or implied, and I confirm that I have satisfied myself as to the property's existence and location prior to the execution of this contract.

I understand that I will be responsible for any real estate taxes on this parcel from the date of sale April 15, 2025. I further understand that in the event I owe delinquent taxes to the Grayson County or if I am named as a Defendant in any delinquent tax suit filed by Grayson County, that this contract may be made null and void and I agree to forfeit any right, title or interest that I may have in the real estate to the next highest bidder as listed in the auction documents.

If the balance of the purchase price is not paid in full within fifteen (15) days of confirmation, I agree to forfeit the deposit and pay any charges incurred by the Special Commissioner or the Court in collecting on the delinquent amount. I further understand that if I fail to comply with this Purchaser's Acknowledgement and Contract of Sale, that this real estate may be resold and that I will be responsible for any deficiency upon resale, including any expenses that may be incurred.

I understand that the former owner(s) of this property may for good cause shown, within ninety (90) days from the entry of the Decree of Confirmation in this matter, petition the Court to have the matter reheard. I understand that title to the property described herein will be taken in the name(s) indicated below and I represent that I have the authority to purchase and title the property in the name(s) shown below.

	Signature
	Print Name:
	Address:
	Phone:
	Email:
Title will be taken in the name of:	

Type of Interest: 
Tenants in Common 
Tenants by Entirety with ROS 
Joint Tenants 
None

#### **CERTIFICATION**

It is hereby certified that the above-referenced purchaser has, on this April 15, 2025 acknowledged and executed the foregoing Purchaser's Acknowledgment and Contract of Sale. I further certify that the contact information and signature shown above belong to the aforementioned purchaser and are true and correct to the best of my knowledge.

Taxing Authority Consulting Services, PC

Tax Map No. 32-A-52A

Owner: Deran McDarrell Brewer

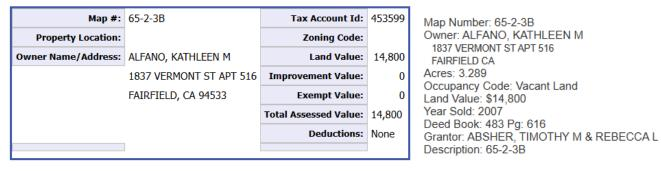


Map Number: 32-A-52A Owner: ALLEN TESTERMAN 610 BEECH GROVE LN GALAX VA 24333 Acres: 1.995 Occupancy Code: DW Mobile Home Building Value: \$55,200 Land Value: \$24,500 Year Built: 1998 Year Sold: 1991 Deed Book: 262 Pg: 333 Description: 32-A-52A Physical Address: 498 BUCK MTN TROUTDALE VA 24378



Tax Map No. 65-2-3B

#### Owner: Kathleen M. Alfano





Tax Map No. 98-A-12

Owner: David Keith Goodman

Map #:	98-A-12	Tax Account Id:	441018
Property Location:		Zoning Code:	
Owner Name/Address:	GOODMAN, DAVID KEITH	Land Value:	60,100
	PO BOX 1253	Improvement Value:	0
	COBB, CA 95426	Exempt Value:	0
		Total Assessed Value:	60,100
		Deductions:	None

#### **Deed indicates 11 acres more or less**

Recorded in the Grayson County Circuit Court Clerk's Office on August 18, 1975 as Deed Book 159, Page 608

# Not Mapped on GIS

Tax Map No. 25A1-4-114

#### Owner: Bonnie G. Plummer

Мар #:	25A1-4-114	Tax Account Id:	446937
Property Location:	165 W MAIN ST	Zoning Code:	
Owner Name/Address:	PLUMMER, BONNIE G	Land Value:	10,000
	17 SUNSHINE LN	Improvement Value:	60,000
	FRIES, VA 24330	Exempt Value:	0
		Total Assessed Value:	70,000
		Deductions:	None

Map Number: 25A1-4-114 Owner: MIRANDA VAUGHAN 17 SUNSHINE LN FRIES VA 24330 Occupancy Code: Dwelling Building Value: \$60,000 Land Value: \$10,000 Year Built: 1900 Year Sold: 2019 Will Book: 19 Pg: 60 Grantor: PLUMMER, BONNIE G Description: 25A1-4-114 Physical Address: 165 MAIN FRIES VA 24330



Tax Map No. 61-A-10

Owner: Viola D. Blevins, Estate

Map #:	61-A-10	Tax Account Id:	439278
Property Location:	1387 POND MTN LN	Zoning Code:	
Owner Name/Address:	BLEVINS, VIOLA D ESTATE	Land Value:	13,200
	11271 TOOLE CREEK ROAD	Improvement Value:	43,600
	ABINGDON, VA 24210	Exempt Value:	0
		Total Assessed Value:	56,800
		Deductions:	None

Map Number: 61-A-10 Owner: RONNIE BLEVINS 11271 TOOLE CREEK ROAD ABINGDON VA 24210 Acres: 1 Occupancy Code: Dwelling Building Value: \$43,600 Land Value: \$13,200 Year Built: 1972 Year Sold: 2015 Deed Book: 586 Pg: 417 Will Book: 15 Pg: 92 Description: 61-A-10 Physical Address: 1387 POND MTN WHITETOP VA 24292



Tax Map No. 32-A-70B

Owner: Kenneth Miller

Map #: 32-A-70B		Tax Account Id:	445317
Property Location:	20 HONEY GROVE RD	Zoning Code:	
Owner Name/Address:	MILLER, KENNETH ETAL	Land Value:	16,500
	20 HONEY GROVE LN	Improvement Value:	8,300
	TROUTDALE, VA 24378	Exempt Value:	0
		Total Assessed Value:	24,800
		Deductions:	None

#### **Deed indicates 0.19 acres more or less**

Recorded in the Grayson County Circuit Court Clerk's Office on September 18, 1997 as Deed Book 323, Page 317

# Not Mapped on GIS

Tax Map No. 25D1-A-48

#### Owner: Darren Dewayne Lineberry

Мар #:	25D1-A-48	Tax Account Id:	444276
Property Location:	647 EAGLE BOTTOM RD	Zoning Code:	
Owner Name/Address:	LINEBERRY, DARREN DEWAYNE ETALS	Land Value:	8,000
	647 EAGLE BOTTOM RD	Improvement Value:	82,700
	FRIES, VA 24330	Exempt Value:	0
		Total Assessed Value:	90,700
		Deductions:	None

Map Number: 25D1-A-48 Owner: BRADLEY LINEBERRY 647 EAGLE BOTTOM RD FRIES VA 24330 Acres: 0.25 Occupancy Code: Dwelling Building Value: \$82,700 Land Value: \$8,000 Year Built: 2018 Will Book: 17 Pg: 100 Grantor: LINEBERRY, IMA JEAN Description: 25D1-A-48 Physical Address: 647 EAGLE BOTTOM FRIES VA 24330



Tax Map No. 58-A-122

Owner: Sandra B. Martin

Мар #:	58-A-122	Tax Account Id:	443426
Property Location:	65 PIGEON LN	Zoning Code:	
Owner Name/Address:	MARTIN, SANDRA B & TERRY JAMES BURC	Land Value:	9,500
	65 PIGEON LN	Improvement Value:	86,300
	GALAX, VA 24333	Exempt Value:	0
		Total Assessed Value:	95,800
		Deductions:	None

Map Number: 58-A-122 Owner: MARTIN, SANDRA B & TERRY JAMES BURC HAM 65 PIGEON IN GALAX VA 24333 Acres: 0.58 Occupancy Code: Dwelling Building Value: \$86,300 Land Value: \$9,500 Year Built: 1980 Year Built: 1980 Year Sold: 2015 Deed Book: 589 Pg: 277 Grantor: BURCHAM, SHIRLEY B Description: 58-A-122 Physical Address: 65 PIGEON GALAX VA 24333



Tax Map No. 74-A-44

**Owner: Timothy Frazier** 

				Map Number: 74-A-44
Map #:	74-A-44	Tax Account Id:	445298	Owner: FRAZIER, TIMOTHY S 2195 RIVERSIDE DR
Property Location:	583 RIDING TRAIL RD	Zoning Code:		INDEPENDENCE VA 24348 Acres: 9.1
Owner Name/Address:	FRAZIER, TIMOTHY S	Land Value:	53,000	Occupancy Code: Fair Value Land Value: \$53,000
	2195 RIVERSIDE DR	Improvement Value:	0	Year Built: 1953
	INDEPENDENCE, VA 24348	Exempt Value:	0	Deed Book: 405 Pg: 331 Grantor: MCMICKLE, RUTH
		Total Assessed Value:	53,000	Description: 74-A-44 Physical Address:
	1	Deductions:	None	583 RIDING TRAIL INDEPENDENCE VA 24348
	1			INDEPENDENCE VA 24346



Tax Map No. 64-A-4

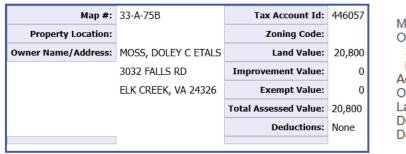
**Owner: Isaac Blevins** 

Map #:	64-A-4	Tax Account Id:	438499
Property Location:	1877 MIDDLE FORK LN	Zoning Code:	
Owner Name/Address:	BLEVINS, ISAAC & WIFE	Land Value:	98,500
	1877 MIDDLE FORK LN	Improvement Value:	45 <b>,</b> 900
	WHITETOP, VA 24292	Exempt Value:	0
		Total Assessed Value:	144,400
		Deductions:	None

Map Number: 64-A-4 Owner: NORMA MCMEANS 1575 MIDDLE FORK LN WHITETOP VA 24292 Acres: 21.5 Occupancy Code: Dwelling Building Value: \$45,900 Land Value: \$98,500 Year Built: 2005 Year Sold: 2005 Deed Book: 451 Pg: 435 Description: 64-A-4 Physical Address: 1877 MIDDLE FORK WHITETOP VA 24292



Tax Map No. 33-A-75B Owner: Doley C. Moss



Map Number: 33-A-75B Owner: MOSS, DOLEY C ETALS 3032 FALLS RD ELK CREEK VA 24326 Acres: 4.63 Occupancy Code: Vacant Land Land Value: \$20,800 Deed Book: 534 Pg: 26 Description: 33-A-75B



Tax Map No. 39-A-85

**Owner: Gracy Mae Spears** 

Map #:	39-A-85	Tax Account Id:	449437
Property Location:	1773 TURKEY KNOB RD	Zoning Code:	
Owner Name/Address:	SPEARS, GRACY MAE	Land Value:	12,300
	1773 TURKEY KNOB RD	Improvement Value:	26,400
	FRIES, VA 24330	Exempt Value:	0
		Total Assessed Value:	38,700
		Deductions:	None
			]

Map Number: 39-A-85 Owner: SPEARS, GRACY MAE 1773 TURKEY KNOB RD FRIES VA 24330 Acres: 2 Occupancy Code: Dwelling Building Value: \$26,400 Land Value: \$12,300 Year Built: 1934 Deed Book: 233 Pg: 261 Description: 39-A-85 Physical Address: 1773 TURKEY KNOB



Tax Map No. 73A2-A-103

#### Owner: Irene C. Bennett

Map #:	73A2-A-103	Tax Account Id:	444424	Map Number: 73A2-A-103 Owner: BENNETT, IRENE C & THOMAS MY
Property Location:	523 MELROSE LN	Zoning Code:		1615 MEADOWVIEW LN
Owner Name/Address:	BENNETT, IRENE C & THOMAS MYERS JR	Land Value:	11,000	MARTINSVILLE VA 24112
	1615 MEADOWVIEW LN	Improvement Value:	51,000	Acres: 0.544 Occupancy Code: Dwelling
	MARTINSVILLE, VA 24112	Exempt Value:	0	Building Value: \$51,000
		Total Assessed Value:	62,000	Land Value: \$11,000 Year Built: 1950
		Deductions:	None	Year Sold: 2015
	]		1	Deed Book: 589 Pg: 839 Grantor: BENNETT, IRENE C & THOMAS MY
				Description: 73A2-A-103

Physical Address: 523 MELROSE INDEPENDENCE VA 24348



Tax Map No. 25C-A-22

Owner: Clarence M. Brown

Мар #:	25C-A-10	Tax Account Id:	442207
Property Location:	STEVENS CREEK RD	Zoning Code:	
Owner Name/Address:	BROWN, CLARENCE M EST	Land Value:	8,000
	1244 STEVENS CREEK RD	Improvement Value:	2,000
	FRIES, VA 24330	Exempt Value:	0
		Total Assessed Value:	10,000
		Deductions:	None

Map Number: 25C-A-22 Owner: FRANCES DORSEY 1244 STEVENS CREEK RD FRIES VA 24330 Acres: 0.75 Occupancy Code: Dwelling Building Value: \$46,700 Land Value: \$46,700 Land Value: \$8,000 Year Built: 1900 Year Sold: 2007 Deed Book: 169 Pg: 426 Will Book: 07 Pg: 118 Description: 25C-A-22 Physical Address: 1244 STEVENS CREEK FRIES VA 24330



Tax Map No. 25C-A-10

#### Owner: Clarence M. Brown

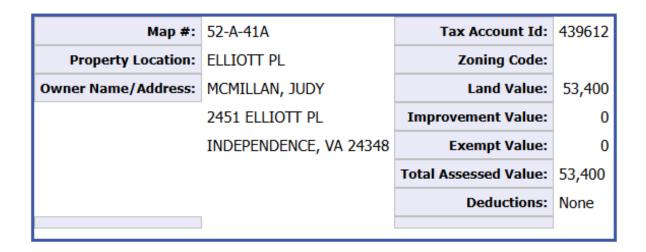
Map #:	25C-A-10	Tax Account Id:	442207
Property Location:	STEVENS CREEK RD	Zoning Code:	
Owner Name/Address:	BROWN, CLARENCE M EST	Land Value:	8,000
	1244 STEVENS CREEK RD	Improvement Value:	2,000
	FRIES, VA 24330	Exempt Value:	0
		Total Assessed Value:	10,000
		Deductions:	None

Map Number: 25C-A-10 Owner: FRANCES DORSEY 1244 STEVENS CREEK RD FRIES VA 24330 Occupancy Code: Fair Value Building Value: \$2,000 Land Value: \$8,000 Year Sold: 2007 Deed Book: 259 Pg: 90 Will Book: 07 Pg: 118 Description: 25C-A-10 Physical Address: STEVENS CREEK



Tax Map No. 52-A-41A

Owner: Judy McMillian



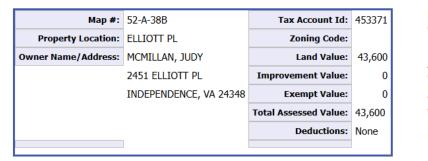
#### **Deed indicates 10 acres more or less**

Recorded in the Grayson County Circuit Court Clerk's Office on January 7, 1952 as Deed Book 105, Page 319

# Not Mapped on GIS

Tax Map No. 52-A-38B

Owner: Judy McMillian




Map Number: 52-A-38B Owner: JUDY MCMILLAN ESTATE 2451 ELLIOTT PL INDEPENDENCE VA 24348 Acres: 7.019 Occupancy Code: Vacant Land Land Value: \$43,600 Year Sold: 2024 Will Book: 24 Pg: 3 Description: 52-A-38B Physical Address: ELLIOTT

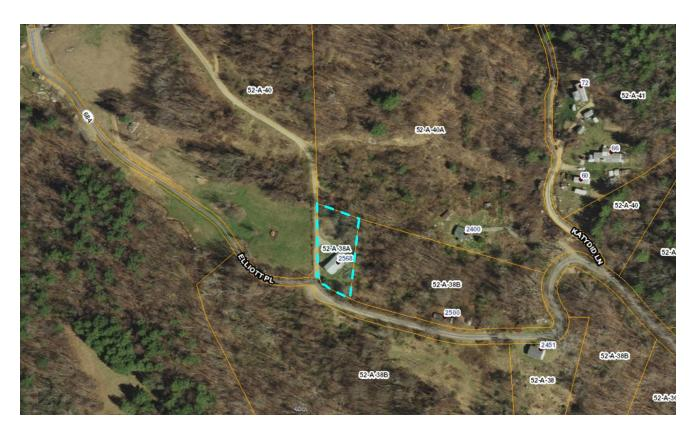


Tax Map No. 52-A-38A

#### Owner: Carl S. McMillian



Map Number: 52-A-38A Owner: MCMILLIAN, CARL S & JUDY B 2568 ELLIOT PL INDEPENDENCE VA 24348 Acres: 0.46 Occupancy Code: Dwelling Building Value: \$69,600 Land Value: \$16,500 Year Built: 1959 Deed Book: 166 Pg: 535 Description: 52-A-38A Physical Address: 2568 ELLIOT INDEPENDENCE VA 24348



Tax Map No. 62-A-110

**Owner: Mamie Reedy** 

Map #:	62-A-110	Tax Account Id:	447087
Property Location:	15569 PARKWAY BLVD	Zoning Code:	
Owner Name/Address:	REEDY, MAMIE	Land Value:	16,500
	605 BURLINGTON CT	Improvement Value:	13,900
	EDGEWOOD, MD 21040	Exempt Value:	0
		Total Assessed Value:	30,400
		Deductions:	None

Map Number: 62-A-110 Owner: KATHERINE WILES 605 BURLINGTON CT EDGEWOOD MD 21040 Acres: 1 Occupancy Code: Dwelling Building Value: \$13,900 Land Value: \$16,500 Year Built: 1900 Deed Book: 121 Pg: 224 Description: 62-A-110 Physical Address: 15569 PARKWAY



Tax Map No. 55-A-18

Owner: George C. Frye

Singlewide trailer on property will be included

Map #:	55-A-18	Tax Account Id:	442868
Property Location:	2195 RIVERSIDE DR	Zoning Code:	
Owner Name/Address:	FRYE, GEORGE C & NANCY	Land Value:	14,000
	2195 RIVERSIDE DR	Improvement Value:	0
	INDEPENDENCE, VA 24348	Exempt Value:	0
		Total Assessed Value:	14,000
		Deductions:	None

Map Number: 55-A-18 Owner: FRYE, GEORGE C & NANCY 2195 RIVERSIDE DR INDEPENDENCE VA 24348 Acres: 0.5 Occupancy Code: Vacant Land Mobile Home Land Value: \$14,000 Deed Book: 190 Pg: 168 Description: 55-A-18 Physical Address: 2195 RIVERSIDE INDEPENDENCE VA 24348



Tax Map No. 70-A-9

Owner: Katherine McKinney Sexton

Map #:	70-A-9	Tax Account Id:	445025
Property Location:	7522 WILSON HWY	Zoning Code:	
Owner Name/Address:	SEXTON, KATHERINE MCKINNEY	Land Value:	16,500
	101 HIGH ST	Improvement Value:	16,500
	GALAX, VA 24333	Exempt Value:	0
		Total Assessed Value:	33,000
		Deductions:	None
	]		]

Map Number: 70-A-9 Owner: SEXTON, KATHERINE MCKINNEY 101 HIGH ST GALAX VA 24333 Acres: 1 Occupancy Code: Dwelling Building Value: \$16,500 Land Value: \$16,500 Year Built: 1950 Will Book: 06 Pg: 78 Description: 70-A-9 Physical Address: 7522 WILSON INDEPENDENCE VA 24348



#### **NOTES**
