NOTICE OF PUBLIC AUCTION SPECIAL COMMISSIONER'S SALE OF REAL ESTATE COUNTY OF PRINCE WILLIAM, VIRGINIA

Pursuant to the terms of those certain Decrees of Sale entered in the Circuit Court of County of Prince William, the undersigned Special Commissioner will offer for sale at a simulcast (with online and in person bidding) public auction the following described real estate at 15941 Donald Curtis Drive, Woodbridge, Virginia 22191, on July 25, 2024, at 11:00 AM. Dr. A.J. Ferlazzo Building in the Auditorium

The sale of such property is subject to the terms and conditions below, and any term or conditions which may be subsequently posted or announced by Dudley Resources ("Auctioneer") and Taxing Authority Consulting Services, PC ("TACS"). Subsequent announcements take precedence over any prior written or verbal terms of sale.

	Property Owner(s)	Tax Map No.	TACS No.	Property Description
J1	Carlos E. Deener	7597-49- 6341	845908	11702 General Hood Ct. Manassas,
J2	Castillejo Frederica Daphne Louise De	7599-43- 7565	845907	5002 Gum Spring Rd. Manassas,
J3	Conservation Parcel 1 LLC	7298-74- 0282	845848	15280 Heathcote Blvd. Haymarket,
J4	Elsie Suthard	7897-40- 9306	845856	8001 Maplewood Dr. Manassas,
J5	Jose J. Montes	8289-04- 0258	845834	3624 Tripoli Ct. Dumfries,
J6	Morris Harmon	7493-06- 1857	845860	13603 Nokesville Rd. Nokesville,
J7	Myrtle C. English	7892-48- 5758	845857	13108 Canova Dr. Manassas,
J8	Sara Thomas	7197-95- 5281	845897	16106 Thoroughfare Rd. Broad Run
J9	Thomas J. Ashe	7196-87- 2184	845889	16213 Lee Hwy Gainesville,
J10	VH Venture LLC	7893-86- 1937	845862	12232 Purcell Rd. Manassas,
J11	Amanda H. Dade	7198-73- 7609	845878	16312 John Marshall Hwy Broad Run
J12	Russell H. Utterback	7493-29- 6396	845851	13217 Fitzwater Dr. Nokesville
J13	Russell H. Utterback	7494-20- 5400	845851	13251 Fitzwater Dr. Nokesville

J14	Dora R. Popel Gebo Estate	8189-27- 5586	845861	16221 Batestown Rd. Dumfries,
-----	------------------------------	------------------	--------	----------------------------------

GENERAL TERMS OF SALE: All sales are subject to confirmation by the Circuit Court. The Special Commissioner has the right to reject any bids determined to be unreasonable in relation to the estimated value of the Property. Any unsold property will be offered for sale again at the next auction, whenever that may be.

Properties are conveyed by Special Warranty Deed, subject to any easements, covenants, agreements, restrictions, reservations, and any and all rights of record which may affect the property. Properties are offered for sale as-is, where-is, and if-is, with all faults and without any warranty, either expressed or implied. Persons are encouraged to make a visual inspection of the property within the limits of the law and to obtain an independent title search, at their own expense, prior to bidding on any of the properties to determine the suitableness of the property for their purposes. It is not guaranteed that the property has a right-of-way or that it is not landlocked. Property is sold in gross and not by the acre. There is no warranty as to the accuracy of any information contained in the GIS system, nor is the information contained therein a legal representation of any of the features of the property which it depicts. We do not provide and do not assist with obtaining title insurance or title to personal property.

The sale of property to the highest bidder is not contingent upon obtaining financing. Financing, if needed, is the sole responsibility of the high bidder. By bidding, parties are entering into a legally binding contract, waive all rescission rights, and understand that their bid is immediately binding, irrevocable, and enforceable. Additionally, by bidding, parties are representing that they have read, and agree to be bound by, all terms and conditions for this sale. Failure to complete the property purchase will result in forfeiture of any funds paid and may subject the highest bidder to additional damages, which may include expenses and any deficit upon resale.

PAYMENT TERMS: The highest bidder shall make a deposit in the amount of twenty-five percent (25%) or One Thousand Dollars (\$1,000.00), whichever is higher, **along with a 10% buyer's premium, subject to a minimum of \$150, added to the final bid**. Bids which are less than One Thousand Dollars (\$1,000.00) shall be paid in full at the time of the auction. Deposits shall not exceed Twenty Thousand Dollars (\$20,000) per parcel. Such sum shall be held by the Special Commissioner and credited towards the purchase price following confirmation of the sale. Subsequent taxes will be prorated from the auction date, and the highest bidder will be responsible for taxes from that date forward.

The balance of the purchase price and recording costs for deed recordation shall be deposited by the highest bidder with the Special Commissioner within fifteen (15) days of confirmation of the sale by the Court.

Credit Card information or other proof of funds will be collected as part of the registration process for deposit purposes. If using a credit card, immediately upon conclusion of the Sale, the highest bidder's registered credit card will be charged an initial deposit amount of \$2,500.00, or the minimum deposit amount outlined in the terms above, if less than \$2,500.00.

<u>Terms applicable to In-Person Bidders ONLY</u>: The deposit and buyer's premium are due on the day of the auction. All payments must be made in the form of personal check, cashier's check or money order. <u>No cash will be accepted.</u>

Terms applicable to Online Bidders ONLY: All interested parties must register and be approved by the Auctioneer. Registration and bidding are free of charge and are done through the Auctioneer's website **www.dudleyresources.auction**. If any interested bidders are unable to attend for in-person bidding and wish to bid on property, but do not have access to the internet, please contact Dudley Resources, at (804) 709-1954 for assistance.

The highest bidder will receive their purchase contract and balance due via email following the close of the auction. The contract shall immediately be executed and returned to TACS. The deposit and buyer's premium must be <u>received</u> in full within seven (7) days following the auction closing (no later than August 1, 2024). All payments must be made in the form of certified funds, cashier's check, money order or wire transfer. Cashier's checks and money orders shall be made payable to County of Prince William and forwarded to TACS, at the address shown below. Cash and personal checks will not be accepted. Wire transfer instructions will be provided to the highest bidder upon request.

GENERAL TERMS: To qualify as a purchaser at this auction, you may not owe delinquent taxes to County of Prince William and you may not be a Defendant in any pending delinquent tax matter. Questions concerning the registration and bidding process should be directed to the Auctioneer online at www.dudleyresources.auction, by email to <u>info@dudleyresources.com</u> or by phone to , at (804) 709-1954. Questions concerning the property subject to sale should be directed to TACS online at <u>www.taxva.com</u>, by email to <u>taxsales@taxva.com</u>, by phone to Jennifer Halligan at 804-548-4429, or by writing to the address below.

Taxing Authority Consulting Services, PC Attn: Tax Sales P.O. Box 31800 Henrico, Virginia 23294-1800

SAMPLE "Online bidders ONLY" PURCHASER'S ACKNOWLEDGEMENT AND <u>CONTRACT OF SALE</u>

PURCHASER'S ACKNOWLEDGEMENT AND CONTRACT OF SALE At that certain real estate tax sale which closed on ______, the undersigned was the highest bidder on the real estate described below, for a bid price of \$______.

Case Name	Buy
Tax Map No.	Bid
Account No.	Cree
TACS No.	Tota

Buyer's Premium: \$	
Bid Deposit: \$	_
Credit Card Hold: \$()
Total Due Now: \$	

I understand that the above-referenced "Total Due Now" is required to be <u>received</u> by TACS **no later than** ______ and that the balance and the deed recordation cost will be due within fifteen days after confirmation of this sale by the Circuit Court of the ______, Virginia.

Certified funds shall be made payable to _______ and forwarded to TACS at the address below. Wire transfer instructions will be provided on request. All payments must reference the Tax Map No. of the parcel. I understand that cash and personal checks will not be accepted. I understand that in the event my payment is returned, improperly tendered, or is otherwise not made, I may be liable for damages, the contract of sale may be voided, and the next highest bidder may be contacted to purchase the property. I understand that this property is being sold subject to any covenants, easements, agreements, restrictions, reservations, conditions of record, and any claims of persons in possession.

I understand that this property may not have a right-of-way to a public road, and I hereby accept this limitation. I understand that I will be notified at the address below of the date the Special Commissioner intends to ask the Court to confirm this sale, and that this Court hearing will be my last opportunity to raise any questions concerning this sale. I understand that this property is offered for sale as-is, with all faults and without any warranty, either expressed or implied, and I confirm that I have satisfied myself as to the property's existence and location **prior to** the execution of this contract. I understand that I will be responsible for any real estate taxes on this parcel from the auction closing date. I understand that in the event I owe delinquent taxes to or am named as a Defendant in any delinquent tax suit filed by the above-named locality, that this contract shall be voidable and I agree to forfeit any right, title or interest that I may have in the real estate to the next highest bidder as listed in the auction documents.

I understand that if I fail to comply with this Purchaser's Acknowledgement and Contract of Sale, or if the balance of the purchase price is not paid in full within fifteen (15) days of confirmation, I agree to forfeit all amounts paid and pay any charges incurred by the Special Commissioner or the Court in collecting on the delinquent amount, that this real estate may be resold, and that I will be responsible for any deficiency upon resale. 5 I understand that by bidding, I have entered into a legally binding contract and that I waive all rescission rights. I understand that my bid was immediately binding, irrevocable, and enforceable. I also understand that my electronic signature shall be considered true and accurate for the purposes of this transaction.

I understand that the former owner(s) of this property may for good cause shown, within ninety (90) days from the entry of the Decree of Confirmation in this matter, petition the Court to have the matter reheard. I understand that title to the property described herein will be taken in the name(s) indicated below and I represent that I have the authority to purchase and title the property in the name(s) shown below.

	High Bidder Electronic Signature	
	Date:	
Bidder Name:		
Street Address:		
City, State, ZIP:		
Phone:		
Email:		

Title will be taken in the name of:

Type of Interest: Tenants in Common 🗆 Tenants by Entirety with ROS 📮 Joint Tenants with ROS 🗖 N/A 📮

If **<u>purchaser</u>** contact information is different from <u>**bidder**</u> contact information, please provide it below.

CERTIFICATION

It is hereby certified that TACS has received this Purchaser's Acknowledgment and Contract of Sale, signed and dated by the above-referenced bidder, on _____.

Taxing Authority Consulting Services, PC Attn: Tax Sales (____) P.O. Box 31800 Henrico, Virginia 23294-1800

SAMPLE "In-person bidders ONLY" PURCHASER'S ACKNOWLEDGEMENT AND <u>CONTRACT OF SALE</u>

At that certain Special Commissioner's sale held on Thursday, July 25, 2024 in the cause styled Prince William County v. _____ (Case No. _____), the undersigned was the highest bidder on the real estate described below, for a bid price of \$_____, and a buyer's premium of \$_____.

Tax Map No.

Account No.


I understand that a deposit of \$_____ (25% of the purchase price or \$1,000.00, whichever is more, or the entire purchase price if less than \$1,000.00, or \$20,000.00 if purchase price is more than \$80,000.00) is required to be deposited today with the Special Commissioner and that the balance will be due within fifteen (15) days after confirmation of this sale by the Circuit Court City Prince William County, Virginia. Further, I understand that a buyer's premium is required in this auction and have agreed to pay \$_____ as a buyer's premium.

I understand that this property is being sold subject to any covenants, easements, agreements, restrictions, reservations, conditions of record, and any claims of persons in possession. I understand that this property may not have a right-of-way to a public road, and I hereby accept this limitation. I understand that I will be notified at the address below of the date the Court intends to confirm this sale, and that this Court hearing will be my last opportunity to raise any questions concerning this sale. I understand that this property is offered for sale as-is, with all faults and without any warranty, either expressed or implied, and I confirm that I have satisfied myself as to the property's existence and location prior to the execution of this contract.

I understand that I will be responsible for any real estate taxes on this parcel from the date of sale (auction date). I further understand that in the event I owe delinquent taxes to the Prince William County or if I am named as a Defendant in any delinquent tax suit filed by the Prince William County, Virginia, that this contract may be made null and void and I agree to forfeit any right, title or interest that I may have in the real estate to the next highest bidder as listed in the auction documents.

If the balance of the purchase price is not paid in full within fifteen (15) days of confirmation, I agree to forfeit the deposit and pay any charges incurred by the Special Commissioner or the Court in collecting on the delinquent amount. I further understand that if I fail to comply with this Purchaser's Acknowledgement and Contract of Sale, that this real estate may be resold and that I will be responsible for any deficiency upon resale, including any expenses that may be incurred.

I understand that the former owner(s) of this property may for good cause shown, within ninety (90) days from the entry of the Decree of Confirmation in this matter, petition the Court to have the matter reheard. I understand that title to the property described herein will be taken in the name(s) indicated below and I represent that I have the authority to purchase and title the property in the name(s) shown below.



Type of Interest: Tenants in Common Tenants by Entirety with ROS Joint Tenants None

CERTIFICATION

It is hereby certified that the above-referenced purchaser has on this 25th day of July 2024, acknowledged and executed the foregoing Purchaser's Acknowledgment and Contract of Sale. I further certify that the contact information and signature shown above belong to the aforementioned purchaser and are true and correct to the best of my knowledge.

Taxing Authority Consulting Services, PC

PARCEL J1---- CARLOS E. DEENER

GPIN: 7597-49-6341 TACS No.: 845908

Assessment value: \$167,100



Account Numbe	er 022186	Property Addre	ess:
Owner Name	DEENER CARLOS E	11702 GENERAL HOOD CT	
Owner Address Use Code	5 11702 GENERAL HOOD CT MANASSAS VA 20109 971 Vacant Land	MANASSAS VA 2	20109
	Description		
	Description Assessment Info	2024 Assessm	ent
Neighborhood		2024 Assessm Land - Market Value	ent \$167,10
Neighborhood Fire House	Assessment Info		
0	Assessment Info 02017 Groveton / Battlefield Pk Area	Land - Market Value	\$167,10
Fire House	Assessment Info 02017 Groveton / Battlefield Pk Area	Land - Market Value Land - Use Value	\$167,100 \$0

Legal Disclaimer: Non-confidential real estate assessment records are public information under Virginia law, and internet display of non-confidential property information is specifically authorized by Virginia Code 58.1-3122.2. While Prince William County has worked to ensure that the assessment data contained herein is accurate, the Prince William County assumes no liability for any errors, omissions, or inaccuracies in the information provided for any reliance on any maps or data provided herein. Please consult Prince William County records for official information.

PARCEL J2---- CASTILLEJO FREDERICA DAPHNE LOUISE DE

GPIN: 7599-43-7565 TACS No.: 845907

Assessment value: \$112,300



Legal Disclaimer: Nonconfidential real estate assessment records are public information under Virginia law, and internet display of non-confidential property information is specifically authorized by Virginia Code 58.1-3122.2. While Prince William County has worked to ensure that the assessment data contained herein is accurate, the Prince William County assumes no liability for any errors, omissions, or inaccuracies in the information provided for any reliance on any maps or data

Account Number	022089	Property Addr	ess:
Owner Name	DE CASTILLEJO FREDERICA DAPHNE LOUISE	5002 GUM SPRI	
Owner Address	HOHMANN ETAL PO BOX 9194	MANASSAS VA 20109	
Owner Address	RICHMOND VA 23227	·	
Use Code	971 Vacant Land		
Use Code	9/1 Vacant Land Description		
Use Code		2024 Assessm	ent
Use Code	Description	2024 Assessm Land - Market Value	ent \$112,300
	Description Assessment Info		
Neighborhood	Description Assessment Info 02017 Groveton / Battlefield Pk Area	Land - Market Value	\$112,300
Neighborhood Fire House	Description Assessment Info 02017 Groveton / Battlefield Pk Area	Land - Market Value Land - Use Value	\$112,300 \$0

provided herein. Please consult Prince William County records for official information.

PARCEL J3---- CONSERVATION PARCEL 1, LLC

GPIN: 7298-74-0282 TACS No.: 845848

Assessment value: \$168,700



Property Information							
Account Number	229913		Property	Address:			
Owner Name	CONSERVATION PARCEL 1 LLC		15280 HEATHCOTE BLVD				
Owner Address	PO BOX 6777 WASHINGTON DC 20020-0477		HAYMARKET VA 20169				
Use Code	971 Vacant Land						
Description							
	PCL E	3					
Assess	nent Info	2024 Assessment		nt			
Neighborhood			Market Value	\$168,700			
Fire House	05 - Gainesville	Land - Use Value		\$100,700			
Special District		Impr - Market Value		\$0			
Zoning	Agricultural	Total -	Market Value	\$168,700			
Acres	11.6620						
	Owner Name Owner Address Use Code Assess Neighborhood Fire House Special District Zoning	Owner Name CONSERVATION PARCEI Owner Address PO BOX 6777 WASHINGTON DC 2002 WASHINGTON DC 2002 Use Code 971 Vacant Land Descript Descript PCL E PCL E Neighborhood 04016 Evergreen Fire House 05 - Gainesville Special District Agricultural	Owner Name CONSERVATION PARCEL 1 LLC Owner Address PO BOX 6777 WASHINGTON DC 20020-0477 WASHINGTON DC 20020-0477 Use Code 971 Vacant Land Description PCL B Assessment Info Neighborhood 04016 Evergreen Fire House 05 - Gainesville Land Special District Agricultural Total -	Owner Name Owner AddressCONSERVATION PARCEL 1 LLC PO BOX 6777 WASHINGTON DC 20020-0477 971 Vacant Land15280 HEATH HAYMARKETUse Code971 Vacant LandHAYMARKETDescription PCL BPCL BAssessment Info2024 AssessmentNeighborhood04016 Evergreen 05 - GainesvilleLand - Market Value Impr - Market ValueSpecial District ZoningAgriculturalTotal - Market Value			

While Prince William County has worked to ensure that the assessment data contained herein is accurate, the Prince William County assumes no liability for any errors, omissions, or inaccuracies in the information provided for any reliance on any maps or data provided herein. Please consult Prince William County records for official information.

PARCEL J4---- ELSIE SUTHARD

GPIN: 7897-40-9306 **TACS No.: 845856**

Assessment value: \$128,800



			Prope	rty]	[nforma	tion	ı	
	Account Nur Owner Na Owner Add Use Cod	me ress	SUTH 8001 MA MANASSAS 972 Vacant w	VA 20 Inciden	OD DR 111-2200	EC 2	Property Add 8001 MAPLEWO MANASSAS VA	DOD DR
			Assessment Info				2024 Assessm	
Legal Disclaimer: Non-confidential real	Neighborhood Fire House Special Distric		02401 Yorkshire East 18 - Yorkshire Suburban Residential (4/acre) 0.7345			Land - Use Value Impr - Market Value		\$128,800 \$0 \$0
estate assessment records are public	Zoning							\$128,800
information under Virginia law, and	<u>.</u>		<< Previous Card		d 1 of 1	Nex	t Card >>	
internet display of non-confidential property information is specifically	# of Stories Year Built Fin Area	1 1955 1389	# Bedrooms Full Baths Half Baths	5 2 0	Information Basement T Style Exterior W		234 Walk 1 1 Sto 28 All Conc Bloc	ry
authorized by Virginia Code 58.1-3122.2.	Unfin Area Fireplaces	0 1	Basement Area Fin Basement	600 600				

While Prince William County has worked to ensure that the assessment data contained herein is accurate, the Prince William County assumes no liability for any errors, omissions, or inaccuracies in the information provided for any reliance on any maps or data provided herein. Please consult Prince William County records for official information.

PARCEL J5---- JOSE J. MONTES

GPIN: 8289-04-0258 TACS No.: 845834

Assessment value: \$173,700



Legal Disclaimer: Non-		Property Informa	ntion			
confidential	Account Number	247779	Property Addr	ess:		
eal estate	Owner Name	MONTES JOSE J ETAL SURV	3624 TRIPOL	I CT		
assessment records are	Owner Address	3390 DONDIS CREEK DR TRIANGLE VA 22172	DUMFRIES VA 22026			
oublic nformation	Use Code	971 Vacant Land				
nder		Description				
irginia law, nd internet		TRIPOLI HEIGHTS L 23A SE	C 1			
isplay of						
on-		Assessment Info	2024 Assessment			
onfidential	Neighborhood	01172 Possum Pt/Rose Hill/Tripoli	Land - Market Value	\$173,700		
roperty	Fire House	12 - Town Dumfries	Land - Use Value	\$0		
normation	Special District		Impr - Market Value	\$0		
ecifically	Zoning	Dumfries-R-10K sf min	Total - Market Value	\$173,700		
thorized by	Acres	0.2314				
'irginia ode 58.1-		<< Previous Card Card 1 of 0	Next Card >>			

3122.2. While Prince William County has worked to ensure that the assessment data contained herein is accurate, the Prince William County assumes no liability for any errors, omissions, or inaccuracies in the information provided for any reliance on any maps or data provided herein. Please consult Prince William County records for official information.

PARCEL J6---- MORRIS HARMON

GPIN: 7493-06-1857 TACS No.: 845860

Assessment value: \$112,300



Account Number	000362		Property	Address:
Owner Name	HARMON MORRIS C/O SUSAN SIMM		13603 NOKESVILLE	
Owner Address	628 N ALFRED ST		NOKESVILLE VA 2018	
	ALEXANDRIA VA 22314	-1823		
Use Code	971 Vacant Land			
	Descript 69-1-1			
Assess			2024 Assessme	nt
Assess Neighborhood	69-1-1	.8	2024 Assessme - Market Value	
	69-1-1 ment Info	.8 Land		
Neighborhood	69-1-1 ment Info 02140 Nokesville	.8 Land Lan	- Market Value	\$112,300
Neighborhood Fire House	69-1-1 ment Info 02140 Nokesville	.8 Land Lan Impr	- Market Value d - Use Value	\$112,300 \$0

Legal Disclaimer: Non-confidential real estate assessment records are public information under Virginia law, and internet display of non-confidential property information is specifically authorized by Virginia Code 58.1-3122.2. While Prince William County has worked to ensure that the assessment data contained herein is accurate, the Prince William County assumes no liability for any errors, omissions, or inaccuracies in the information provided for any reliance on any maps or data provided herein. Please consult Prince William County records for official information.

PARCEL J7---- MYRTLE C. ENGLISH

GPIN: 7892-48-5758 TACS No.: 845857

Assessment value: \$161,200



Account Number

Owner Name

Owner Address

Property Information

Property Address:

13108 CANOVA DR

MANASSAS VA 20112

003746

ENGLISH MYRTLE C

8336 SHADY GROVE CIR

MANASSAS VA 20110

Legal Disclaimer: Non-confidential real estate assessment records are public information under Virginia law, and internet display of nonconfidential property information is specifically authorized by Virginia Code 58.1-3122.2. While Prince William County has worked to ensure that the assessment data contained herein is accurate, the Prince William County assumes no liability for any errors, omissions,

or inaccuracies in the

Use Cod	le	972 Vacant w I	ncide	ental Structure			
			De	scription			
	A	ssessment Info			2024 Assessm	ent	
Neighborhood 02812 Dumfries Rd / Hoadly Rd Area				dly Rd Area	Land - Market Value	\$161,200	
Fire House 19 - Col					Land - Use Value	\$0	
Special Distric				Impr - Market Value	\$0		
Zoning		Agricult	ural		Total - Market Value	\$161,200	
Acres		2.000	0				
	<<	Previous Card	Ca	rd 1 of 1	Next Card >>		
		Dwe	elling	J Information			
# of Stories	1.5	# Bedrooms	3	Basement Type	0 Not Applica	ble	
Year Built	1950	Full Baths	1	Style	2 1 1/2 Story		
Fin Area	1735	Half Baths	0	Exterior Wall	28 All Conc Block/Cement		
Unfin Area	0	Basement Area	0				
Fireplaces	0	Fin Basement	0				

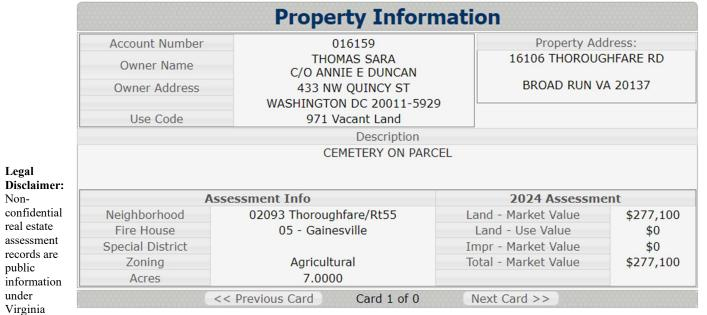
information provided for any reliance on any maps or data provided herein. Please consult Prince William County records for official information.

PARCEL J8---- SARA THOMAS

GPIN: 7197-95-5281 TACS No.: 845897

Assessment value: \$277,100





law, and internet display of non-confidential property information is specifically authorized by Virginia Code 58.1-3122.2. While Prince William County has worked to ensure that the assessment data contained herein is accurate, the Prince William County assumes no liability for any errors, omissions, or inaccuracies in the information provided for any reliance on any maps or data provided herein. Please consult Prince William County records for official information.

PARCEL J9---- THOMAS J. ASHE

GPIN: 7196-87-2184 TACS No.: 845889 Assessment value: \$129,100 Note: No visible access



Legal Disclaimer: Nonconfidential real estate assessment records are public information under Virginia law, and internet display of non-confidential property information is specifically authorized by Virginia Code 58.1-3122.2. While Prince William County has worked to ensure that the assessment data contained herein is accurate, the Prince William County assumes no liability for any errors, omissions, or inaccuracies in the information provided for any reliance on any maps

Account Number	015030	Property Address: 16213 LEE HWY GAINESVILLE VA 20155	
Owner Name	ASHE THOMAS J		
Owner Address	8106 BUCKLAND MILL RD GAINESVILLE VA 20155		
Use Code	971 Vacant Land		
	Description		
	Description Assessment Info	2024 Assessm	ent
Neighborhood		2024 Assessm Land - Market Value	ent \$129,100
Neighborhood Fire House	Assessment Info		
Neighborhood Fire House Special District	Assessment Info 02104 Greenwich / Upper Vint Hill	Land - Market Value	\$129,100
Fire House	Assessment Info 02104 Greenwich / Upper Vint Hill	Land - Market Value Land - Use Value	\$129,100 \$0

or data provided herein. Please consult Prince William County records for official information.

PARCEL J10---- VH VENTURE LLC

GPIN: 7893-86-1937 TACS No.: 845862

Assessment value: \$153,800



Account Number	003870	Property Address:		
Owner Name	VH VENTURE LLC	12232 PURCEL	L RD	
Owner Address Use Code	PO BOX 1824 MANASSAS VA 20108 971 Vacant Land	MANASSAS VA 20112		
	Description			
		2024 Accorem	ont	
Neighborhood	Assessment Info	2024 Assessm		
Neighborhood	Assessment Info 02808 Heritage Woods/Fair Hill Est.	Land - Market Value	\$153,800	
Fire House	Assessment Info	Land - Market Value Land - Use Value		
	Assessment Info 02808 Heritage Woods/Fair Hill Est.	Land - Market Value	\$153,800 \$0	

Legal Disclaimer: Non-confidential real estate assessment records are public information under Virginia law, and internet display of non-confidential property information is specifically authorized by Virginia Code 58.1-3122.2. While Prince William County has worked to ensure that the assessment data contained herein is accurate, the Prince William County assumes no liability for any errors, omissions, or inaccuracies in the information provided for any reliance on any maps or data provided herein. Please consult Prince William County records for official information.

PARCEL J11---- AMANDA H. DADE

GPIN: 7198-73-7609 TACS No.: 845878

Assessment value: \$109,900



Account Number	014581		Property Address:	
Owner Name Owner Address	DADE AMANDA H & CHESTER E HELMS 1574 LAWRENCE ST RAHWAY NJ 07065 971 Vacant Land		16312 JOHN MAR BROAD RUN V	
Use Code	971 Vacant Lanu			
	Description			
A	Description		2024 Assessm	ent
A: Neighborhood	••••••	Lan	2024 Assessme	
	ssessment Info			
Neighborhood	ssessment Info 02093 Thoroughfare/Rt55	La	d - Market Value	\$109,900
Neighborhood Fire House	ssessment Info 02093 Thoroughfare/Rt55	La Imp	d - Market Value and - Use Value	\$109,900 \$0

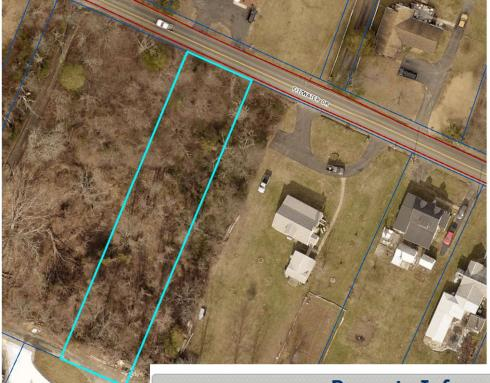
Legal

Disclaimer: Non-confidential real estate assessment records are public information under Virginia law, and internet display of non-confidential property information is specifically authorized by Virginia Code 58.1-3122.2. While Prince William County has worked to ensure that the assessment data contained herein is accurate, the Prince William County assumes no liability for any errors, omissions, or inaccuracies in the information provided for any reliance on any maps or data provided herein. Please consult Prince William County records for official information.

PARCEL J12---- RUSSELL H. UTTERBACK

GPIN: 7493-29-6396 TACS No.: 845851

Assessment value: \$123,500 Note: land may not perc



		Property Inform	nation	
	Account Number	000863	Property Ad	dress:
	Owner Name	UTTERBACK RUSSELL H ETA	13217 FITZW/	ATER DR
	Owner Address	417 SNAKE CREEK RD		
Legal Disclaimer: Non-		HILLSVILLE VA 24343-1746	NOKESVILLE V	A 20181
confidential real estate	Use Code	971 Vacant Land		
assessment records are		Description		
public information under				
Virginia law, and				
internet display of non-				
confidential property information is	A	ssessment Info	2024 Assessme	ent
specifically authorized	Neighborhood	02124 Fitzwater Dr - West	Land - Market Value	\$123,500
by Virginia Code 58.1-	Fire House	09 - Nokesville	Land - Use Value	\$0
3122.2. While Prince	Special District		Impr - Market Value	\$0
William County has	Zoning	Agricultural	Total - Market Value	\$123,500
worked to ensure that	Acres	0.5000		
the assessment data		<< Previous Card Card 1 of 0	Next Card >>	

accurate, the Prince William County assumes no liability for any errors, omissions, or inaccuracies in the information provided for any reliance on any maps or data provided herein. Please consult Prince William County records for official information.

PARCEL J13---- RUSSELL H. UTTERBACK

GPIN: 7494-20-5400 TACS No.: 845851 Assessment value: \$131,600 Note: land may not perc



Legal Disclaimer:

Non-confidential real estate assessment records are public information under Virginia law, and internet display of non-confidential property information is specifically authorized by Virginia Code 58.1-3122.2. While Prince William County has worked

Account Number 257629		Property Ad	ldress:	
Owner Name	UTTERBACK RUSSELL H ETAL	13251 FITZW	13251 FITZWATER DR	
Owner Address Use Code	417 SNAKE CREEK RD HILLSVILLE VA 24343-1746 971 Vacant Land		NOKESVILLE VA 20181	
	Description			
A	Description ssessment Info	2024 Assessm	ent	
A: Neighborhood		2024 Assessm Land - Market Value	ent \$131,600	
	ssessment Info			
Neighborhood	ssessment Info 02124 Fitzwater Dr - West	Land - Market Value	\$131,600	
Neighborhood Fire House	ssessment Info 02124 Fitzwater Dr - West	Land - Market Value Land - Use Value	\$131,600 \$0	

to ensure that the assessment data contained herein is accurate, the Prince William County assumes no liability for any errors, omissions, or inaccuracies in the information provided for any reliance on any maps or data provided herein. Please consult Prince William County records for official information.

PARCEL J14---- DORA R. POPEL GEBO ESTATE

GPIN: 8189-27-5586 TACS No.: 845861

Assessment value: \$145,500



Non-confidential real estate assessment records are public information under Virginia law, and internet display of non-confidential property information is specifically authorized by Virginia Code 58.1-3122.2. While Prince William County has worked to ensure that the assessment data contained herein is accurate, the Prince William County assumes no liability for any errors, omissions, or

Account Number	008264	Property	Address:
Owner Name	GEBO DORA R POPEL EST	ATE 16921 BATE	STOWN RD
Owner Address	16921 BATESTOWN RD		
	DUMFRIES VA 22025	DUMFRIES	VA 22025
Use Code	971 Vacant Land		
	Description		
	SADIE COLE LAND L		
Ass			ient
Ass Neighborhood	SADIE COLE LAND L	15 & 16	
	SADIE COLE LAND L	15 & 16 2024 Assessn	
Neighborhood	SADIE COLE LAND L essment Info 01166 Mine Road Area	15 & 16 2024 Assessn Land - Market Value	\$145,500
Neighborhood Fire House	SADIE COLE LAND L essment Info 01166 Mine Road Area	15 & 16 2024 Assessm Land - Market Value Land - Use Value	\$145,500 \$0

inaccuracies in the information provided for any reliance on any maps or data provided herein. Please consult Prince William County records for official information.

NOTES
